FOR LEASE IN TANASBOURNE TRADE AREA **ANDERGLEN MARKETPLACE**

ADDRESS 2364 NW Amberbrook Drive | Hillsboro, OR

AVAILABLE SPACE

2,603 SF

RENTAL RATE

\$26.00/SF/YR, NNN

TRAFFIC COUNTS

NE Cornell Rd - 23,138 ADT ('22)

HIGHLIGHTS

• Amberglen Marketplace is located on a 217 acre campus setting with 1.3 million SF of office/flex space. The Amberglen Business Park has approximately 3,000 employees.

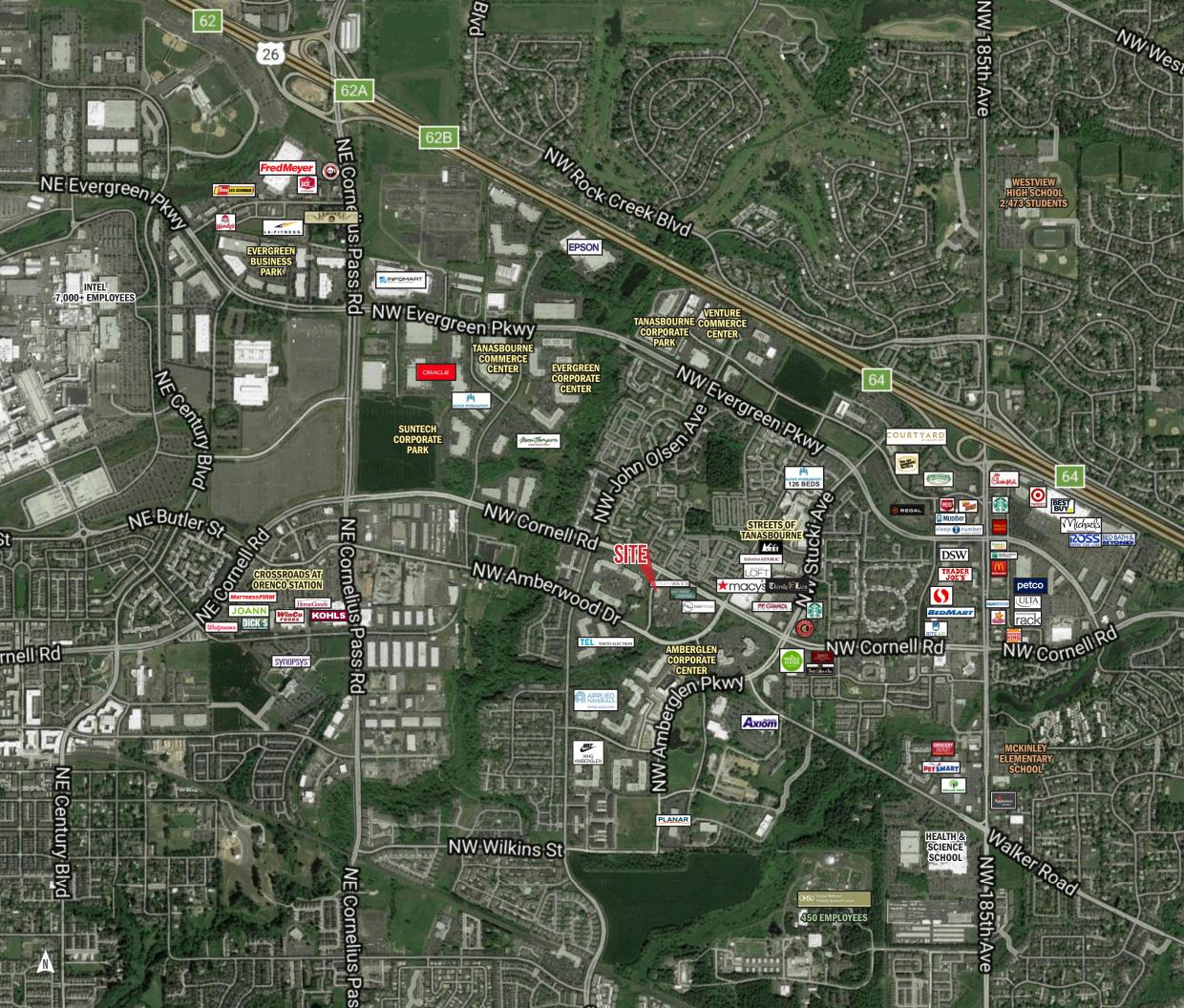
ORTHODONTICS

- Located near The Streets of Tanasbourne with over 370,000 SF of retail in the sought after Tanasbourne trade area.
- Co-tenants include MÜV Fitness, Urban Waxx, Insomnia Coffee and more.
- Close proximity to Kaiser Permanente's 280,000 SF hospital with 126 beds and 1,100 employees. Other nearby businesses include Nike World Campus, several Intel Plants, OHSU Research Institute, Portland Community College Rock Creek and Epson.
- Signage is available on Cornell Rd.



Rob Kimmelman 503.449.2591 | rob@cra-nw.com 503.224.6791 www.naielliott.com George Macoubray gmacoubray@naielliott.com

Nick Stanton nstanton@naielliott.com



MW West Union 2364 NW AMBERBROOK DRIVE HILLSBORD, OR

NW Conell Rd

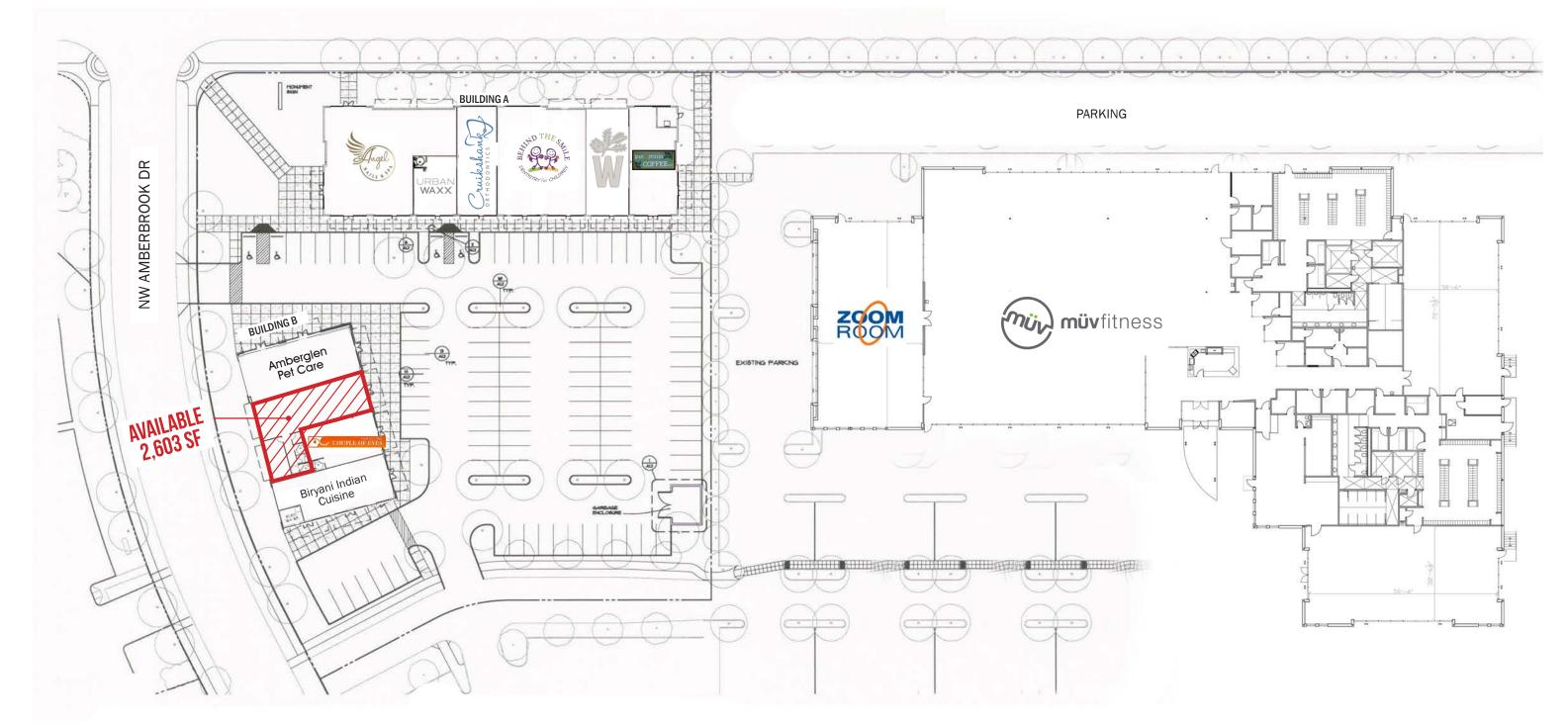
Anna Cololan

NW-1-74th

FIVE OAKS MIDDLE SCHOOL 1,045 STUDENTS

NW SUBSET HWY

CRA



NE CORNELL RD

The information contained herein has been obtained from sources Commercial Realty Advisors NW LLC deems reliable. We have no reason to doubt its accuracy, but Commercial Realty Advisors NW LLC does not guarantee the information. The prospective buyer or tenant should carefully verify all information obtained herein. Space Plans are for marketing purposes only and should be verified.

AMBERGLEN MARKETPLACE 2364 NW AMBERBROOK DRIVE

HILLSBORO, OR



AMBERGLEN MARKETPLACE 2364 NW AMBERBROOK DRIVE

DEMOGRAPHIC SUMMARY

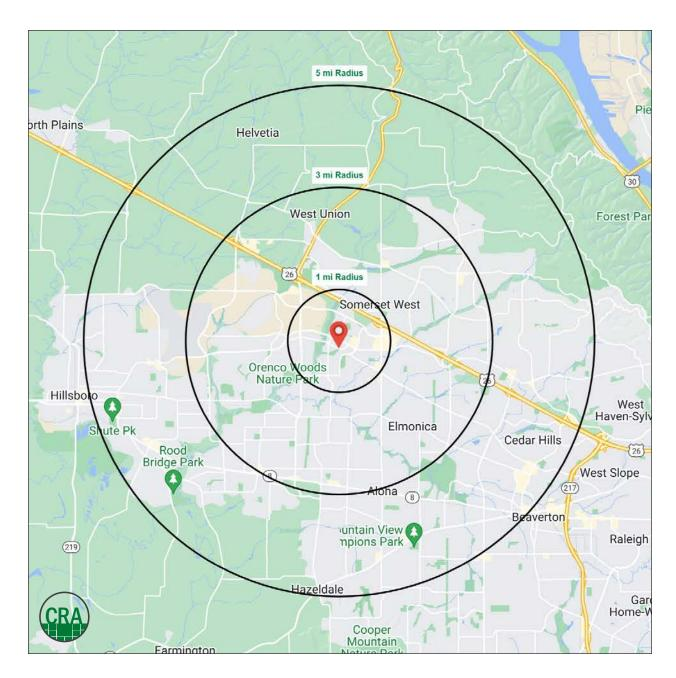
HILLSBORO, OR

Source: Regis – SitesUSA (2023)	1 MILE	3 MILE	5 MILE
Estimated Population 2023	18,574	136,771	287,070
Projected Population 2028	18,893	141,256	298,566
Average HH Income	\$114,469	\$139,062	\$140,899
Median Home Value	\$452,670	\$486,208	\$504,074
Daytime Demographics 16+	16,066	79,308	158,223
Some College or Higher	78.5%	79.5%	76.2%

\$114,469

Average Household Income 3 MILE RADIUS

> **29.9** Median Age 1 MILE RADIUS



Summary Profile

2010-2020 Census, 2023 Estimates with 2028 Projections Calculated using Weighted Block Centroid from Block Groups



Lat/Lon: 45.5365/-122.884

Amberglen Marketplace	1 mi	3 mi	5 mi
Hillsboro, OR 97006	radius	radius	radius
Population			
2023 Estimated Population	18,574	136,771	287,070
2028 Projected Population	18,893	141,256	298,566
2020 Census Population	18,449	135,820	283,714
2010 Census Population	13,516	113,840	243,917
Projected Annual Growth 2023 to 2028	0.3%	0.7%	0.8%
Historical Annual Growth 2010 to 2023	2.9%	1.5%	1.4%
2023 Median Age	29.9	34.9	35.5
Households			
2023 Estimated Households	8,886	54,485	108,968
2028 Projected Households	9,481	58,934	118,705
2020 Census Households	8,723	53,423	106,365
2010 Census Households	6,368	44,100	90,784
Projected Annual Growth 2023 to 2028	1.3%	1.6%	1.8%
Historical Annual Growth 2010 to 2023	3.0%	1.8%	1.5%
Race and Ethnicity			
2023 Estimated White	57.9%	59.4%	60.2%
2023 Estimated Black or African American	5.6%	3.7%	3.4%
2023 Estimated Asian or Pacific Islander	19.0%	20.3%	17.6%
2023 Estimated American Indian or Native Alaskan	0.7%	0.7%	0.8%
2023 Estimated Other Races	16.8%	15.9%	18.0%
2023 Estimated Hispanic	17.4%	15.9%	18.8%
Income			
2023 Estimated Average Household Income	\$114,469	\$139,062	\$140,899
2023 Estimated Median Household Income	\$94,175	\$112,842	\$113,382
2023 Estimated Per Capita Income	\$54,766	\$55,439	\$53,555
Education (Age 25+)			
2023 Estimated Elementary (Grade Level 0 to 8)	1.6%	2.7%	4.1%
2023 Estimated Some High School (Grade Level 9 to 11)	4.0%	2.5%	3.1%
2023 Estimated High School Graduate	15.8%	15.3%	16.5%
2023 Estimated Some College	20.0%	19.8%	19.8%
2023 Estimated Associates Degree Only	6.2%	8.7%	8.5%
2023 Estimated Bachelors Degree Only	31.6%	29.6%	28.3%
2023 Estimated Graduate Degree	20.8%	21.3%	19.7%
Business			
2023 Estimated Total Businesses	1,041	5,102	10,313
2023 Estimated Total Employees	12,425	44,816	83,336
2023 Estimated Employee Population per Business	11.9	8.8	8.1
2023 Estimated Residential Population per Business	17.9	26.8	27.8

©2023, Sites USA, Chandler, Arizona, 480-491-1112 Demographic Source: Applied Geographic Solutions 4/2023, TIGER Geography - RS1

This report was produced using data from private and government sources deemed to be reliable. The information herein is provided without representation or warranty.

For more information, please contact:

ROB KIMMELMAN 503.449.2591 | rob@cra-nw.com GEORGE MACOUBRAY 503.504.2957 | gmacoubray@naielliott.com NICK STANTON 503.784.0407 | nstanton@naielliott.com

KNOWLEDGE

RELATIONSHIPS

EXPERIENCE



15350 SW Sequoia Parkway, Suite 198 • Portland, Oregon 97224
www.cra-nw.com 503.274.0211

The information herein has been obtained from sources we deem reliable. We do not, however, guarantee its accuracy. All information should be verified prior to purchase/leasing. View the Real Estate Agency Pamphlet by visiting our website, <u>www.cra-nw.com/home/agency-disclosure.html</u>. CRA PRINTS WITH 30% POST-CONSUMER, RECYCLED-CONTENT MATERIAL.